

AG INVESTMENTS

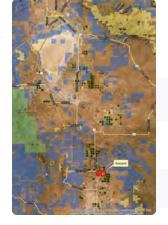
For further information, please contact:


Jack Doughty

4960 South Gilbert Road Suite 1-606 Chandler, AZ 85249

Office: (480) 802-2305 Cell: (602) 228-0563

jdoughty@threeriversag.com www.threeriversag.com





RUCKER CANYON ROAD FARM

Cochise County, Arizona 1.120 Acres

Offered by: Jack Doughty, Three Rivers Ag Investments

LOCATION This productive and efficient farm is

> located at the southeast corner of US Highway 191 and Rucker Canyon Road within the White Water Draw area of the Sulphur Springs Valley, approximately three miles north of Elfrida, Cochise County, Arizona.

ACREAGE Total Acres 1.120

> Water Right Acres 840 Pivot Irrigation Acres 840

LEGAL Generally described as Section 26; and the north half and the southwest quarter of

Section 27, T19S, R26E, G&SRB&M, Cochise County, Arizona.

401-36-020, 021, 051 and 064 APN

IRRIGATION There are eight active irrigation wells delivering water to seven center pivot

> sprinklers. Wells range from 750' - 1,000' deep with 8" turbine pumps set at an average depth of 480'. Pumps are powered by electric motors. Pivot sprinklers include seven full circle Zimmatics. The farm has irrigation water rights by its

inclusion with the Douglas Active Management Area.

SOILS Class II and III soils suitable for irrigated crop production typically grown in the area.

ELEVATION From 4,215' to 4,300'

ZONING RU4, minimum 4-acre lot size per residence, Cochise County.

FLOOD ZONE Zone X, areas determined to be outside the 0.2% annual chance floodplain per

FEMA Map 04003C1675F.

TAXES \$2,869.12 per year based on 2022 taxes.

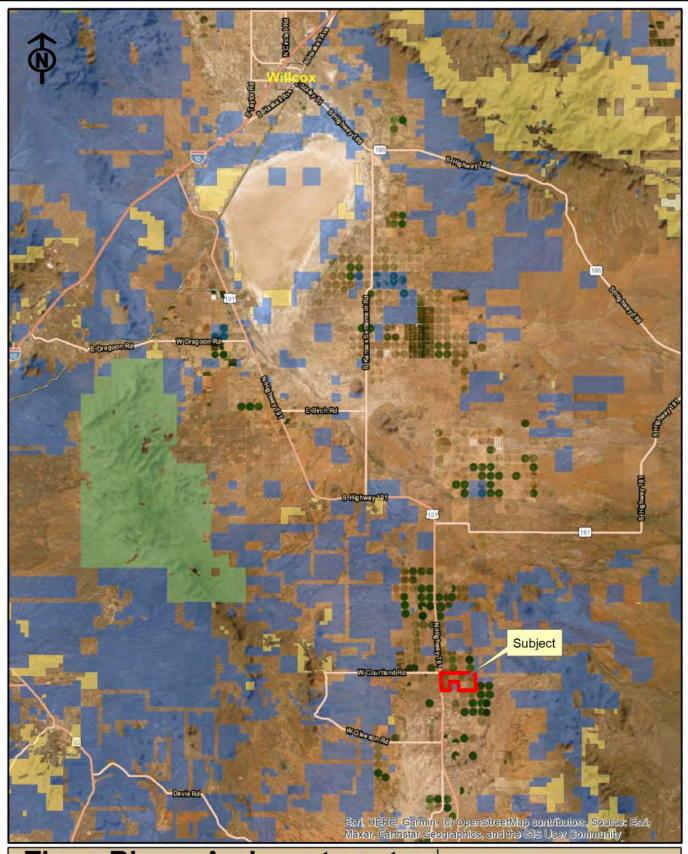
PRICE \$6,720,000 or \$6,000 per acre

TERMS Cash

COMMENTS • Cash rent tenants available, contact listing agent.

• Excellent air drainage provides potential for permanent plantings.

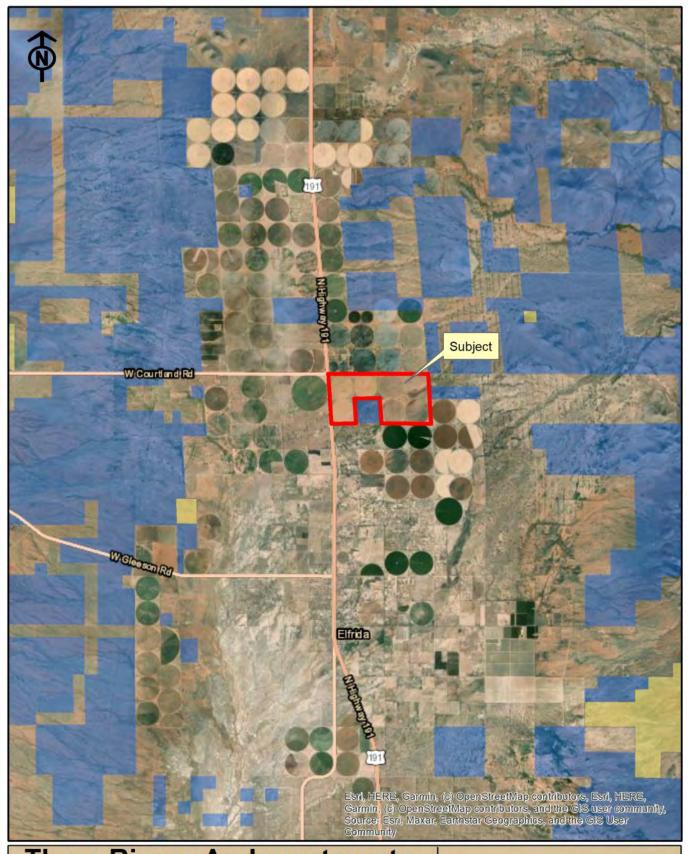




Three Rivers Ag Investments Rucker Canyon Road Farm, 1,120 acres Location Map

Jack M. Doughty (480) 802-2305 (Office)


Copyright 2023 Three Rivers Ag Investments - All rights reserved



Three Rivers Ag Investments Rucker Canyon Road Farm, 1,120 acres Area Map

Jack M. Doughty (480) 802-2305 (Office)

Copyright 2023 Three Rivers Ag Investments - All rights reserved



Three Rivers Ag Investments
Rucker Canyon Road Farm, 1,120 acres
Aerial Map

Jack M. Doughty (480) 802-2305 (Office)

Copyright 2023 Three Rivers Ag Investments - All rights reserved

RUCKER CANYON ROAD FARM, COCHISE COUNTY, AZ



Pivot No. 3, nine tower Zimmatic



Well No. 1, drilled 2/24/20, 1090' deep, 250 hp, 1,000 GPM

RUCKER CANYON ROAD FARM, COCHISE COUNTY, AZ



West view of north boundary, Rucker Canyon Road



2023 corn crop